

Two Rivers Meet walk, Wareham

Although the coastal routes draw the crowds, this Wareham river walk is an absolute treat, especially in the Autumn and Winter, when the reeds and weeds are not quite so tall. The path follows the River Frome, and follows the Poole Harbour Trail, which meanders along a 4 mile route through meadows and tree lined paths, as well as providing beautiful views of the river.



DISTANCE







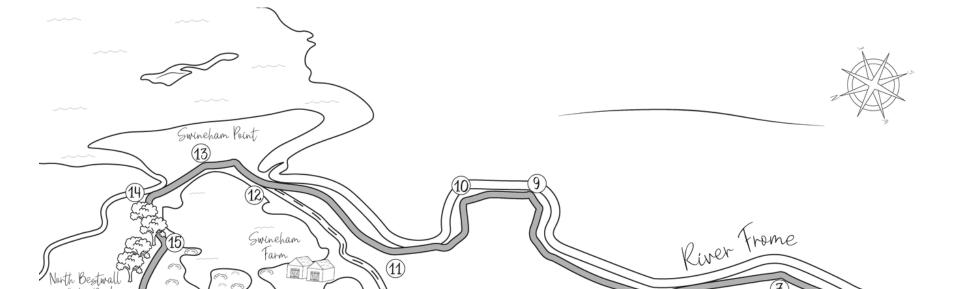
1hrs 31mins

ns 3.7 miles

60ft

Fields & Paths

Yes - woof!*



The Basic Steps

1. Start at the cemetery close to the church SY 9256 8726 Park either along the cemetery road or in the pay and display car park just near the church. Walk along the cemetery road, away from the town.

Dist to next: 0.06mi

2. Turn right and follow the path SY 9265 8727 Follow the sign to the Frome Valley Trail. Walk along the footpath towards the entrance to the caravan and campsite. Dist to next: 0.02mi



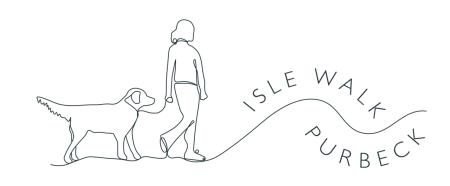
- 3. Turn left SY 9267 8723
 Follow the footpath sign
 Dist to next: 0.02mi
- 4. Turn right SY 9271 8724
 Follow the path to the river, over the wooden bridge and along the wooden slats.
 Dist to next: 0.09mi
- 5. Turn left and walk along the river SY 9274 8709 Dist to next: 0.33mi

6. Follow the path along the river SY 9311 8672 Dist to next: 0.16mi

Wareham

- 7. Keep following the path with river on the right SY 9331 8688 Dist to next: 0.21mi
- 8. Keep following the path SY 9329 8721 Walk through some trees and go past two 4 knots signs Dist to next: 0.38mi
- 9. Keep following the path round the meanders in the river SY 9385 8727
 Dist to next: 0.11mi
- 10. Keep following the path SY 9385 8744 Dist to next: 0.24mi
- 11. Follow the path with water meadow on left SY 9365 8770





Two Rivers Meet walk, Wareham

12. Turn right at the signpost SY 9408 8790 Follow the sign to the Frome Valley Trail Dist to next: 0.10mi

13. Bear left SY 9423 8796

Follow the path bending away from the river, with the gravel pit on your left - continue until you reach a gate, which takes you through to the meadow at Bestwall Park Dist to next 0.20mi

14. Walk through the meadows SY 9407 8822
The river Piddle will be on your right and trees on your left
Dist to next 0.16mi

15. Follow the path SY 9381 8822

Walk through the a gap in the trees and onto the next gate on the left - follow the sign to Wareham

Dist to next: 0.49mi

16. Follow the track round to the right SY 9276 8805 Continue until you reach a tarmac track and wooden post signed with the OS grid reference SY 930 882 Dist to next: 0.24mi

17. Keep following the track SY 9256 8776

When it becomes a straight road, with a long, grass mound on the right, look for a path and walk up onto the old town walls


Dist to next: 0.20mi

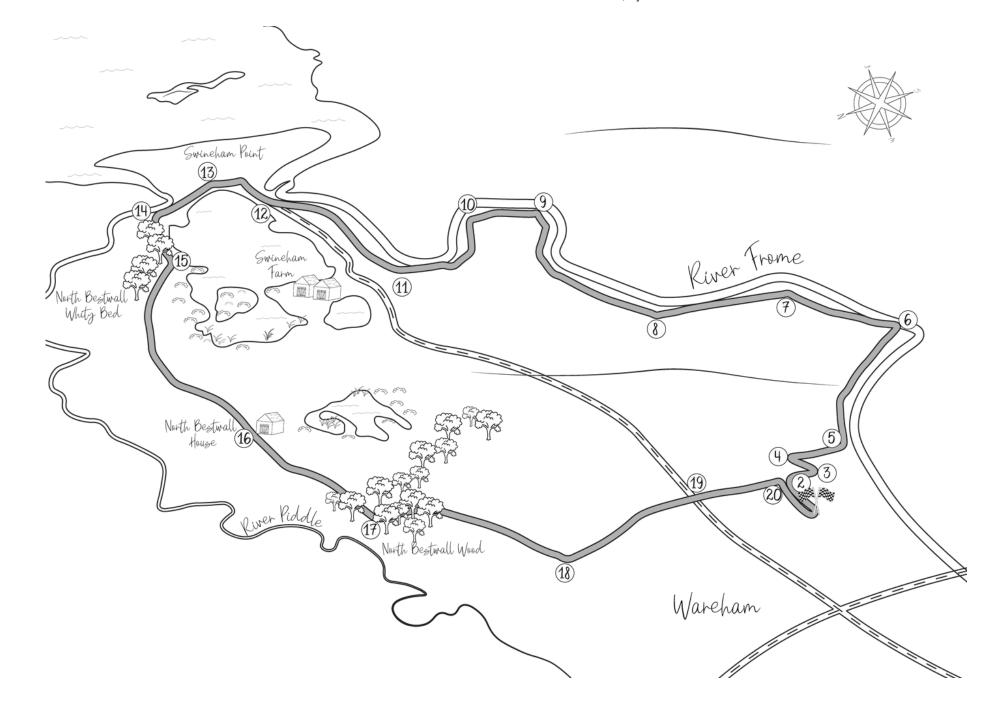
18. Turn left along the walls SY 9265 8746 Follow the path along the old town walls Dist to next: 0.11mi





- 20. Turn right back to the cemetery SY 9267 8727
- 21. Well done, you've finished the walk SY 9256 8726





© 2021 Isle Walk Purbeck